Skinker-DeBaliviere

# SAFETY AND SECURITY REPORT: JANUARY 2018





### Summary Notes: SDB January 2018

- <u>19 Total Crimes</u>
  - This is a 11.76% increase when compared to January 2017 (17 crimes).
    - There has been a decrease in auto theft. There have been increases in assault, burglary, and larceny.
  - There were 6 crime against persons (6 assaults).
    - There was 1 **crimes against persons** in January 2017.
  - Crimes occurred most often on Sunday, Tuesday, and Friday.
- There have been 19 crimes so far in 2018.
  - This is a 11.76% increase compared to this point in 2017 (17).
    - There has been a decrease in auto theft. There have been increases in assault, burglary, and larceny.
  - There have been 6 crime against persons thus far in 2018, compared to 1 crimes against persons in 2017, which is a 500% increase.



### Skinker-DeBaliviere: January 2018

Crime						
Arson	0					
Assault	6					
Auto Theft	1					
Burglary	2					
Homicide	0					
Larceny	10					
Rape	0					
Robbery	0					
Total	19					

Day						
Sunday	4					
Monday	1					
Tuesday	4					
Wednesday	2					
Thursday	3					
Friday	4					
Saturday	1					
Total	19					

Crimes Against						
Persons	6					
Property	13					
Total	19					

Environment

10

9

0

19

Inside

Outside

Unknown

Total

Day/Night						
Day	7					
Night	12					
Total	19					





## SDB: Comparing 2017 and 2018

		Jan	Feb	Mar	Apr	May	Jun	Jul	Aug	Sep	Oct	Nov	Dec	Year End Total
	Arson	0	0	0	0	0	0	0	0	0	0	0	0	0
	Assault	1	5	1	1	3	6	3	1	0	6	0	0	27
	Auto Theft	9	1	1	2	1	2	3	4	4	3	2	1	33
	Burglary	1	3	4	1	3	6	5	4	4	2	3	3	39
0	Homicide	0	0	0	0	0	0	0	0	0	0	0	0	0
$\sim$	Larceny	6	18	5	6	18	11	4	11	17	12	13	13	134
	Rape	0	0	0	0	0	0	0	0	0	0	0	0	0
	Robbery	0	0	3	4	0	0	3	2	4	11	0	0	27
	<b>Total Crimes</b>	17	27	14	14	25	25	18	22	29	34	17	17	259

		Jan	Feb	Mar	Apr	May	Jun	Jul	Aug	Sep	Oct	Nov	Dec	YTD	M/M Change	YTD Change
	Arson	0												0	-	-
	Assault	6												6	500.00%	500.00%
$\infty$	Auto Theft	1												1	-88.89%	-88.89%
$\overline{-}$	Burglary	2												2	100.00%	100.00%
0	Homicide	0												0	-	-
2	Larceny	10												10	66.67%	66.67%
	Rape	0												0	-	-
	Robbery	0												0	-	-
	<b>Total Crimes</b>	19												19	11.76%	11.76%



### Skinker-DeBaliviere: January 2018







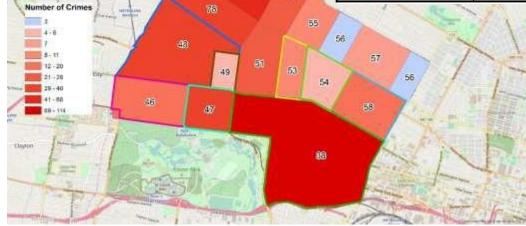
# Appendix 1 Links

- <u>SBD Day/Night Crimes</u>
- SDB Violent Crimes
- SDB Density Map
- SDB Larceny Breakdown
- SDB Inside/Outside Larcenies
- <u>SDB Crime by Day</u>
- SDB Crime by Day and Time
- <u>SDB Crime and CFS by Time</u>
- <u>SDB Crime by Category and Time</u>
- <u>SDB Crime by Category and Day</u>



# District 5 Density Map

		<u>Neighborhood</u>	2010 Population	January Crime Count	Crime Rate per 1000 People
		38. Central West End	14471	114	7.88
		46. Skinker-DeBaliviere	4077	19	4.66
		47. Debaliviere Place	3466	31	8.94
		48. West End	6574	40	6.08
		49. Visitation Park	960	5	5.21
		50. Wells-Goodfellow	5895	68	11.54
		51. Academy	2816	28	9.94
		52. Kingsway West	3441	24	6.97
		53. Fountain Park	1484	11	7.41
Levels Prace Boundary	1	54. Lewis Place	1673	6	3.59
Fourtain Park Boundary		55. Kingsway East*	3542	10	2.82
Central West End Boundary Delladviere Place Roundary		56. The Greater Ville*	6189	3	0.48
Skriver-DeBellvere Boundary	60	57. The Ville	1868	7	3.75
Vacation Park economy Vacateventer Boundary		58. Vandeventer	1682	20	11.89
West End Boundary	62	78. Hamilton Heights	3105	36	11.59
Be of Crimes 4 - 8 7 8- 11 12 - 20 21 - 20 21 - 20 21 - 20 21 - 20	76 55 49 51 53 54	56 57 56			



\*Kingsway East and The Greater Ville neighborhoods are split between District 5 and District 6.



#### District 5 Density Map Explanation

- District 5 Map
  - There are 15 neighborhoods in District 5.
  - The minimum number of crimes in one neighborhood was\_3 (The Greater Ville).
  - The maximum number of crimes in one neighborhood was\_114 (Central West End).
  - The mean number of crimes for the district was 28.13.
- Crime Rate
  - The crime rate was calculated using the population data from the 2010 census data.
  - The minimum crime rate was\_0.48 crimes per 1,000 people (The Greater Ville).
  - The maximum crime rate was\_11.89 crimes per 1,000 people (Vandeventer).
  - The mean crime rate for the district was\_6.85 crimes per 1,000 people.

\*Numbers in District breakdown include reclassified crimes from previous months.



Skinker- DeBaliviere

## **APPENDIX 1**

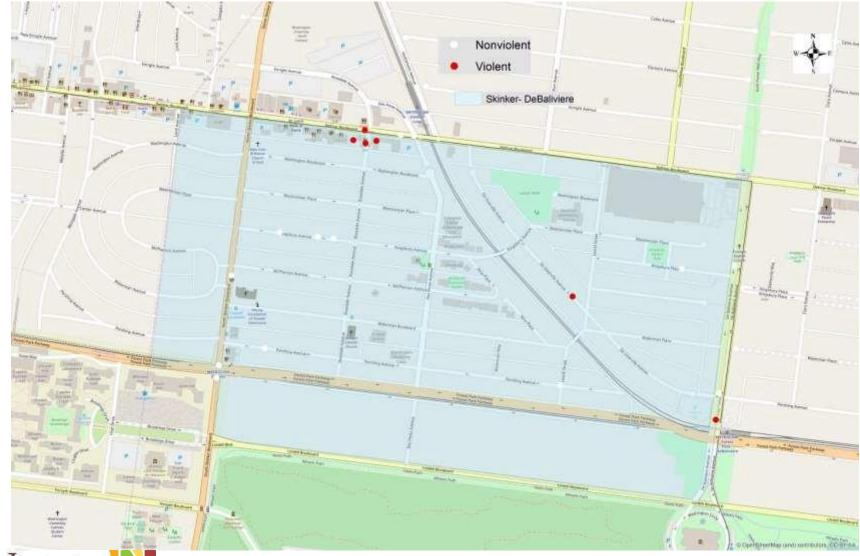


# SDB Day/Night Crimes



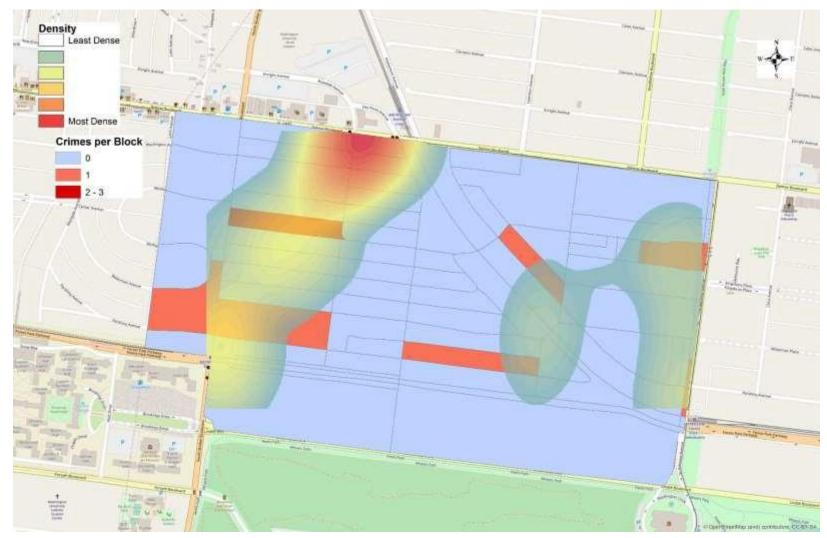


### SDB Violent Crimes





# SDB Density Map





### SDB: January 2018 Larceny Breakdown

Type of Larceny						
All Other	0					
Bicycle	1					
From Building	1					
From Coin Machine	0					
From Motor Vehicle	5					
Motor Vehicle Parts	2					
Purse Snatching	0					
Shoplifting	1					
Total	10					

Environment					
Inside	2				
Outside	8				
Unknown	0				
Total	10				

Monetary Value						
Under \$500	8					
\$500 - \$24,999	2					
Over \$25,000	0					
Total	10					

Time Frame					
12:00am - 3:00am	0				
4:00am - 7:00am	1				
8:00am - 11:00am	0				
12:00pm - 3:00pm	3				
4:00pm - 7:00pm	1				
8:00pm - 11:00pm	5				
Total	10				

Day	
Sunday	0
Monday	0
Tuesday	4
Wednesday	1
Thursday	0
Friday	4
Saturday	1
Total	10

Day/Night	
Day	3
Night	7
Total	10



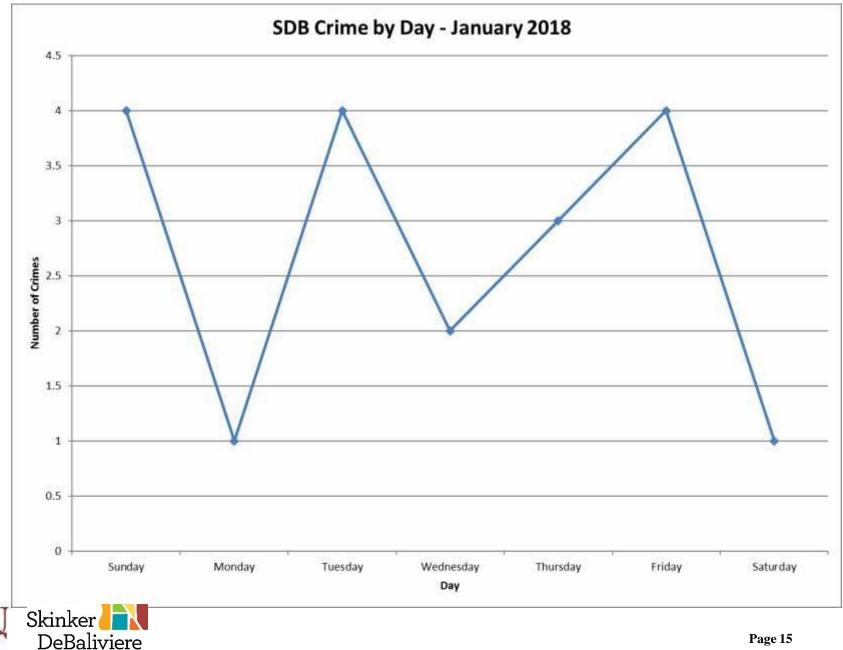


## SDB Inside/Outside Larcenies









COMMUNITY COUNCIL

CONTRACTOR OF STREET

